Grand Test – 1 SOCIAL STUDIES – 10th Class

Topic: Mapping Skills (Paper 1)



Paper 1 - Map Pointing

- 1. The south most point of India main land
- 2. The south most latitude in degrees
- 3. The West most point of India
- 4. The west most longitude in degrees
- 5. Indian Standard Meridian
- 6. The city which is passes Indian standard meridian
- 7. The State where sunrise first
- 8. The highest peak in India
- 9. The prime latitude which is passes through India
- 10. The second longest peninsular river

- 11. Rajasthan
- 12. Hiware Bazar
- 13. Chhattisgarh
- 14. Rampur
- 15. West Bengal
- 16. Tripura
- 17. Kerala
- 18. Uttarapradesh
- 19. Madhya Pradesh
- 20. Chhattisgarh
- 21. Berhampur
- 22. Amaravathi



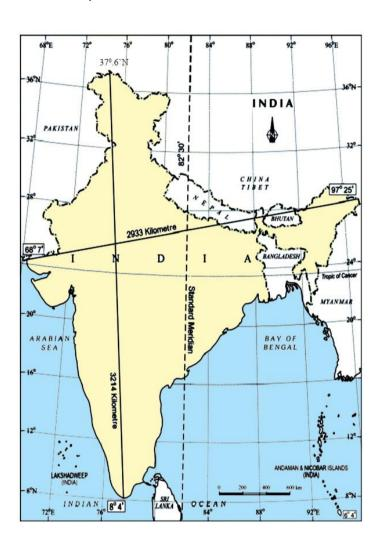
- 23. Jammu & Kashmir
- 24. Ladak
- 25. National Capital Territorial
- 26. Chandigarh
- 27. Pondicherry
- 28. Daiu Daman
- 29. Dadranagar Haweli
- 30. The Islands formed due to volcanic eruption
- 31. Coral Islands
- 32. Pakistan
- 33. Afghanistan
- 34. China
- 35. Nepal

- 36. Bhutan
- 37. Myanmar
- 38. Bangladesh
- 39. The nearest country of India in water
- 40. The nearest country to Lakshadweep
- 41. The strait separating Srilanka from India
- 42. The gulf between Srilanka and India
- 43. The Highest peak in Nilagiri Hills
- 44. The Highest peak in Western Ghats
- 45. The highest peak in Eastern Ghats
- 46. The highest peak in South India
- 47. Ooty
- 48. Kodaikenal
- 49. Nonadanga
- 50. Nallamallas

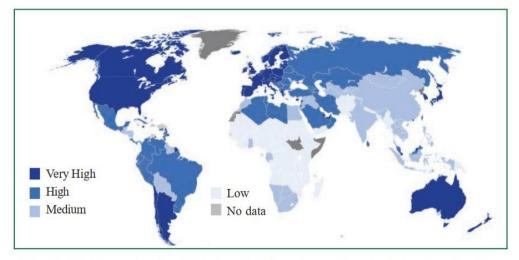


Paper 1 - Map Reading

- 1. Read the following map and answer the below questions.
 - i. Write any two boundary countries of India?
 - ii. The South most latitude of India?
 - iii. The East most longitude of India?
 - iv. The West most longitude of India?
 - v. Which is Indian Standard Meridian?
 - vi. The length between east most point to west most point?



2. Read the following map and answer the below questions.



Map 1: World map showing HD Index. Identify various patterns in different continents.

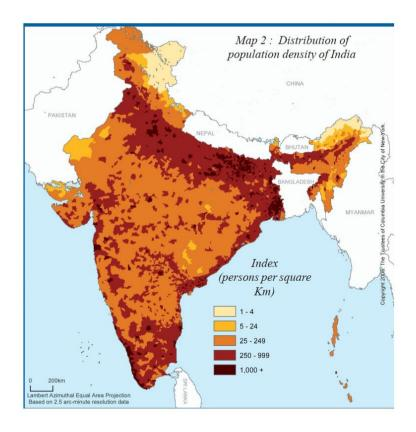
- i. Name any two countries with very high HDI?
- ii. Name any two countries with medium HDI?
- iii. India is in which group of HDI?

3. Read the following map and answer the below questions.



Map 2: Ganga joining with Brahmaputra

- i. Which are the North tributiries of Ganges?
- ii. Which are the South tributiries of Ganges?
- iii. Which city situated on the bank of Yamuna?
- iv. Lucknow is situated on the banka of which river?
- 4. Read the following map and answer the below questions.



- i. Find out if there is any relationship between relief features of India and population density.
- ii. Identify major urban centers across the country. How do you explain the high population density in the cities?